# National Parks & Wildlife Service

# Ballynamona Bog and Corkip Lough SAC (Site code 002339)



**Raised Bog Restoration Plan (Report)** 

Version 2

October 2022

# Contents

1	INTR	ODUCTION	3	
	1.1	PURPOSE OF THE RESTORATION PLAN	3	
	1.2	BALLYNAMONA BOG AND CORKIP LOUGH SAC	3	
	1.3	SITE-SPECIFIC CONSERVATION OBJECTIVES	4	
2	REST	ORATION MEASURES AT BALLYNAMONA BOG AND CORKIP LOUGH SAC	4	
	2.1	INTRODUCTION	4	
	2.2	BLOCKING OF HIGH BOG DRAINS	5	
	2.3	BLOCKING OF DRAINS ON CUTOVER BOG	6	
	2.5	GENERAL SITE MANAGEMENT	8	
3	DRA	INAGE MANAGEMENT PLAN	9	
4	CON	IMUNITY BENEFITS	9	
	5.1	PREPARATORY ACTIONS	10	
	5.2.1	Hydrological characterisation	11	
	5.2.2	<i>Review of restoration proposed measures in line with best practice at time of</i>		
	impl	ementation	11	
	5.3	DETAILED ECOLOGICAL SURVEYS	11	
	5.3.1	Landownership Investigations	12	
	5.3.2	2 Stakeholder consultation and community engagement	12	
	5.3.3	Compensation/land acquisition	13	
	5.3.4	11 - F		
	5.3.5			
	5.3.6			
	5.3.7			
	5.3.8			
	5.3.9			
	in fu	ture	15	
6	REFE	RENCES	18	
7	GLO	GLOSSARY & ACRONYMS		

# Maps:

Map 1 - Ballynamona Bog and Corkip Lough SAC Boundary	. 16
Map 2 - Ballynamona Bog Restoration Proposals	. 17

# 1 Introduction

# 1.1 Purpose of the Restoration Plan

This restoration plan has been developed by National Parks and Wildlife Service (NPWS) of the Department of Housing, Local Government and Heritage to set out proposals for restoration of raised bog and associated habitats at Ballynamona Bog and Corkip Lough Special Area of Conservation (SAC) (002339). This plan identifies technically feasible restoration measures for the various zones of the bog including the high bog, cutover bog and surrounding margins and provides details of progress on implementation of the restoration plan.

The restoration measures set out will enable nature conservation targets for Active Raised Bog (ARB) at this SAC to be met. Although the focus of the restoration plan is on ARB habitat, it is anticipated that restoration measures will also benefit other peatland habitats and can contribute to socioeconomic benefits for the local community, improvements to biodiversity and reduced carbon emissions. Monitoring of this restoration plan will be undertaken to ensure that the intended restoration measures are successfully contributing to the achievement of the site-specific targets for ARB at Ballynamona Bog and Corkip Lough SAC.

Action 1.1: Develop restoration plan further in partnership with stakeholders.

This restoration plan will be developed further in conjunction with stakeholders to ensure that restoration is carried out in such a way that the conservation requirements of the site can be met, whilst minimising any impacts on adjacent land and maximising benefits to the local community. The plan will develop and change over time through input from stakeholders and **will be considered a living document.** The primary aim of this restoration plan is to ensure that site-specific conservation objectives for Ballynamona Bog and Corkip Lough SAC can be met.

Section 2 of the restoration plan sets out the restoration measures that have been proposed for Ballynamona Bog. Section 3 outlines how a drainage management plan for Ballynamona Bog has been developed to support the implementation of this restoration plan. Section 4 describes potential for community benefits to be explored through the plan and Section 5 outlines progress with implementation of the plan.

Map 1 outlines the location and extent of Ballynamona Bog and Corkip Lough SAC and Map 2 illustrates the restoration measures that have been implemented to date as well as any proposed/outstanding restoration measures to be implemented at Ballynamona Bog.

This document provides an outline of the detail of the restoration plan but is supported by detailed datasets that are available on the NPWS Restoration Projects Map Viewer. This map viewer provides NPWS with an up-to-date view of all restoration plan details and supporting information including status of landowner investigations, landowner consent, progress with construction and details of proposed and remaining restoration measures.

# 1.2 Ballynamona Bog and Corkip Lough SAC

Ballynamona Bog and Corkip Lough (SAC) is a diverse site situated approximately 9km west of Athlone, mainly in the townlands of Skeanamuck, Carrowkeeran and Pollalaher, in Co. Roscommon. The site is under multiple private ownership. The SAC comprises a relatively small portion of what was once a large bog complex, and includes areas of high bog and cutover bog, and also the turlough, Corkip Lough. The SAC and surrounding land overlies limestone bedrock and the soils present are derived from limestone drift. The western half of the SAC is dominated by a turlough (Corkip Lough) while the eastern half is dominated by a small raised bog (Ballynamona Bog), a significant part of which is uncut high bog. Much of the SAC is surrounded by low esker ridges which contain areas of species-rich calcareous grassland and scrub. Corkip Lough fluctuates markedly throughout the year

and during the summer the water level drops revealing a species-rich wetland flora.

The SAC has been selected for five Annex I habitats. This restoration plan has been developed to address restoration measures for peatland habitats only. The peatland habitats for which the site has been selected are:

- [7110] Active raised bogs\*
- [7120] Degraded raised bogs still capable of natural regeneration
- [7150] Depressions on peat substrates of the Rhynchosporion
- [91D0] Bog woodland\*

\*Priority habitats

Peat cutting was previously extensive around the SAC but has now ceased. Some areas of cutover bog at the south have been reclaimed for agriculture. Damaging activities associated with these land uses include frequent burning. This recurrent burning is having a serious drying effect on the bog. Drainage, for the most part, is restricted to the cutover areas of the bog. These are all activities that have resulted in loss of habitat and damage to the hydrological status of the site, and pose a continuing threat to its viability.

# 1.3 Site-specific conservation objectives

Detailed site-specific conservation objectives (SSCOs) aim to define the conditions necessary to maintaining or achieving the favourable conservation condition of a habitat or species at site level. The maintenance of habitats and species within sites at favourable condition will contribute to the maintenance of favourable conservation status of those habitats and species at a national level.

A conservation objective has been set for Ballynamona Bog and Corkip Lough SAC for ARB habitat using attributes and targets based on parameters set out in the Habitats Directive. In summary, one of the key targets is to restore the area of ARB to 18.9 ha. The area of ARB was reported as 12 ha during the latest monitoring survey (2000) and it has been determined that there is potential for 1.1 ha of Degraded Raised Bog (DRB) to be restored to ARB on the high bog following restoration measures. There is also long-term potential for 5.8 ha of bog peat-forming habitats (BPFH) to develop if restoration measures are undertaken on cutover areas. Several targets have been set for other attributes relating to the quality and condition of ARB habitat, including a target to restore adequate transitional areas to support/protect the active raised bog and the ecosystem services it provides. The restoration measures proposed by this restoration plan aim to achieve these targets. Further information on the SSCOs can be found in the Ballynamona Bog and Corkip Lough SAC conservation objectives document (NPWS, 2016a) and the conservation objectives supporting document – raised bog habitats (NPWS, 2016b).

# 2 Restoration measures at Ballynamona Bog and Corkip Lough SAC

# 2.1 Introduction

Hydrological processes are key drivers of raised bog ecology, as raised bogs are predominately fed by precipitation. For ARB to develop or be maintained, mean water levels need to be near or at the bog's surface for most of the year. Seasonal fluctuations should not exceed 20cm below ground surface, and water levels in the peat should be within 10cm of the surface, except for very short periods of time (Kelly & Schouten 2002). Gentle slopes that limit intermittent lateral losses of water (through surface run-off) and encourage sustained water-logging are the most favourable to achieve these conditions. These conditions may be maintained on steeper slopes in areas of focused flow (flushes) (Mackin et al., 2017a; Regan et al., 2020). However, it will not be possible to raise the water level to high enough levels across the entire high bog surface, particularly approaching marginal

areas, to enable ARB to develop. Even in high bog areas that do not have potential for ARB to form, water levels should be raised as necessary to support habitat for the areas where ARB can occur.

The main aim of restoration on raised bogs is to maintain or improve the quality of existing areas of ARB or improve the hydrological conditions that will allow ARB to develop in areas with suitable topographic conditions (gentle slopes and/or areas of focused flow). This requires measures to be implemented on both the high bog and cutover areas. Measures implemented on selected areas of cutover will also help to minimise the impact that drainage and cutting has had on the hydrological integrity of the high bog and support a diversity of other transitional wetland habitats (e.g. wet woodland and fen), as well as the species they sustain. Once restored, these transitional cutover zones may provide further ecosystem services through flood attenuation and water supply maintenance and purification, increased carbon sequestration and improvements to the site's overall biodiversity value.

The main restoration measures that may be considered for improving hydrological conditions on raised bogs include:

- Drain blocking (includes drains on both high bog and the margins)
- Removal of forestry/tree clearance
- Installation of marginal dams
- High bog excavation/re-profiling
- Inoculation with *Sphagnum s*pecies
- Bunding on high bog or cutover bog.

Further details on each of these measures can be found in Irish Wildlife Manual No. 99 'Best practice in raised bog restoration in Ireland' (Mackin *et al*, 2017b). Additional measures may be considered in particular instances where there are specific problems that are causing damage to an SAC. The most relevant restoration measures for Ballynamona Bog and Corkip Lough SAC are outlined in Section 2.2 – 2.5 below.

# 2.2 Blocking of high bog drains

Blocking high bog drains slows the flow of water off the surface of the bog and increases the water table in the peat. Drain blocking is a proven and effective restoration measure on Irish raised bogs with minimal maintenance requirements. The approach has been demonstrated at a number of raised bogs in Ireland with very positive results evident in less than 10 years (**Figure 2.1**) as outlined by Fernandez *et al.* (2014).

Sometimes, there are concerns from local communities living close to raised bogs that drain blocking on the high bog will result in, or exacerbate, flooding. Blocking high bog drains, in fact, slows the flow of water off the bog potentially reducing the frequency and magnitude of flood events by restoring the hydrological function of the bog. To address these concerns NPWS have developed a drainage management plan for Ballynamona Bog, with further details of this plan outlined within Section 3.



Figure 2.1 Example of a peat dam to block a typical high bog drain

Action 2.1: Block high bog drains within Ballynamona Bog.

There are a limited number of drains on the high bog at Ballynamona Bog with most of the drainage occurring on the cutover. It is proposed that any unblocked drains on the high bog are blocked with peat dams. Details of the locations of unblocked drains on the high bog can be found in Map 3.

# 2.3 Blocking of drains on cutover bog

Blocking of cutover drains slows the flow of water off the cutover areas and increases the water table in the surrounding peat. This can help to reduce the rate of infiltration through the high bog and can lead to conditions that allow peat to form on the cutover (**Figure 2.2**).

Drain blocking on cutover areas has been carried out at a number of raised bogs in Ireland to date resulting in the development of peat-forming vegetation on cutover areas. As with blocking of high bog drains, there are sometimes concerns from local communities living close to raised bogs that drain blocking on cutover bog will result in, or exacerbate, flooding. Blocking drains on cutover bog can slow the rate at which water is lost from the bog therefore potentially reducing the frequency and magnitude of downstream flood events. This restoration measure is primarily focused on former spread-grounds and only in very rare occasions, where it is absolutely essential, includes agricultural land. Drains in these areas will only be blocked in agreement with landowners and where there is a suitable hydrological barrier such as a functional drain to prevent impacts outside of the restoration area.




Figure 2.2 Water table at the surface of cutover bog following successful drain blocking resulting in *Sphagnum* development less than 10 years after drain blocking (this was previously an area of bare peat)

#### Action 2.2: Block drains on selected cutover areas within Ballynamona Bog.

There are several cutover areas surrounding the bog where blocking of drains may reduce ongoing subsidence of the high bog. In some areas this will also lead to the development of peat forming habitats. It is proposed that these drains are blocked, primarily with peat dams, with some plastic reinforcements where necessary to prevent erosion. The required conditions are for the water table to be maintained at or close to the surface, therefore large areas of standing water or deep pools are not desired. Details of the locations on the cutover where it is proposed to block drains can be found in Map 3.

## 2.4 Cell bunding

Cell bunding involves the creation of individual cells, consisting of a cutoff walls extending into the peat substrate and protruding above the ground surface to create a water table close to or slightly above the gound surface (maximum depth typically 10-20cm). The approach permits the interception of laterally flowing groundwater by low permeability cutoff walls, while the surface bunds prevent lateral discharge of surface water; this also encourages recharge to the underlying

water table, helping contribute to the water balance, while also maintaining an elevated water table in those areas up gradient of standing water. Due to topographic variability the depth of water will also vary significantly resulting in enhanced ecological diversity across the bunded area.

Cell bunds are typically constucted by excavating a trench 1.0-1.5m deep, recompacting the excavated peat into the trench and constucting a bund 0.5-0.6m high above the ground surface (Figure 2.3). Water level control structures (pipes or overflow weirs) are incorporated into these cells as a means to regulate water levels and evenly distribute water across the site.



Figure 2.3 Example of existing cell bund constructed at Cloncrow Bog NHA (The vegetation in this photo has developed in the 2 years since cell construction)

Action 2.3: Construct c. 10.0km of cell bunds at Ballynamona Bog and Corkip Lough SAC

There is significant potential for cell bunding on large sections of cutover at Ballynamona Bog.

# 2.5 General site management

In addition to the proposed measures, it is important that the restoration plan contributes to improving general site management. This includes considering issues such as:

- Fire prevention and response
- Management of littering/fly-tipping

Burning of the high bog can result in significant damage to a raised bog by removing peat-forming vegetation which reduces the capacity of the peat to retain water. This causes much more rapid surface run-off and therefore can result in more widespread drying out and increased peak flows in surrounding streams. Ballynamona Bog has been damaged on several occasions through burning.

Issues such as littering and fly-tipping are also common problems on raised bogs. Depending on the nature of the material dumped this can lead to pollution in surrounding areas.

Action 2.4: Prepare a fire prevention and control plan for Ballynamona Bog in consultation with local stakeholders.

It is proposed that a fire prevention plan is developed for Ballynamona Bog to identify past occurrences of fires, the likely causes and develop an effective plan to prevent fires in future as well as an appropriate response should a fire occur in the future. Issues such as fire prevention and management of littering/fly-tipping also need to be addressed as part of a wider strategy of raising public awareness on the importance of these habitats.

#### 3 Drainage Management Plan

One issue that can cause concerns, particularly for local stakeholders, relates to whether restoration may result in increased flooding in the surrounding area. In many instances bog restoration has the opposite effect by returning more natural hydrological conditions whereby flow is attenuated and reaches the surrounding watercourses more slowly than when drains were present. This is evident at bogs such as Killyconny Bog SAC (000006) where extensive restoration has been carried out on cutover bog and there have been no adverse impacts on adjoining agricultural land.

Nonetheless, many individuals may remain unconvinced on these issues until several years after restoration has taken place. Therefore, in order to provide reassurance, an integrated drainage management plan for the bog and its surroundings has been developed as part of this restoration plan. The drainage management plan is intended to support the conservation objectives for Ballynamona Bog and Corkip Lough SAC by ensuring the drainage network can be maintained without impacting on the conservation objectives. The plan assesses instances of existing impediments to the effective management of the drainage network (e.g., undersized culverts or channels) and provides recommendations in relation to remedial Works and maintenance Works going forward. Implementation of such measures will ensure that the risk of flooding will be significantly reduced.

Action 3.1: Engage with local stakeholders in relation to the implementation of recommendations of the Drainage Management Plan

Implementing this plan will require input from local stakeholders to ensure that required actions can be implemented.

## 4 Community benefits

Through consultation with the local community and other stakeholders it will be possible to develop ideas for maximising socio-economic benefits for the local community through restoration. These might include building or improving existing facilities, where appropriate (i.e. tracks, board walks, bog bridges), encouraging the creation of small tourism enterprises, promoting the benefits to human health and well-being and enhancing the value of the site as an educational resource. There are many cases where local communities, including local businesses, are actively involved in or supporting the conservation and restoration of raised bogs across the country. Examples of this are found at Abbeyleix Bog (Co. Laois), Carrownagappul Bog SAC (Co. Galway), Girley Bog Natural Heritage Area (NHA) (Co. Meath), Lodge Bog (Co. Kildare) and Scohaboy Bog NHA (Co. Tipperary).

Ballynamona Bog offers potential for recreation and amenity based on existing tracks and roadways around the bog. Any proposed amenity facilities will need to be implemented in a way that does not impact on the site-specific conservation objectives for the site.

Apart from immediate economic benefits, the restoration of raised bogs can provide many other benefits to the wider community, such as provision of clean water, flood attenuation and water flow

regulation, preservation of archaeological artefacts and other sources of historical knowledge and, not least, helping Ireland reduce its national greenhouse gas emissions and, therefore, helping to combat climate change.

#### Action 4.1: Optimise the community benefits of the restoration plan.

As the restoration plan is further developed and implemented, opportunities to improve the recreation and amenity value of the bog and surrounding areas and promote local initiatives, while protecting and enhancing its natural values, will be explored by and with the local community. Promoting community involvement in the long-term management of the site both during and after restoration measures are carried out, will be encouraged.

# 5 Restoration Plan Implementation

# 5.1 Preparatory actions

Prior to implementation of the restoration plan several preparatory actions are required before construction of restoration measures can commence. A summary of these preparatory actions is outlined below:

- Hydrological characterisation collation of existing hydrological data, hydrological surveys, instrumentation with monitoring data (where necessary);
- Review of proposed restoration measures in line with best practice at the time of implementation (including exploring opportunities to implement enhanced measures);
- Detailed ecological surveys (primarily comprising surveys of cutover areas, but where necessary also includes high bog areas e.g., if ecotopes have not been surveyed in many years);
- Landownership Investigations (investigations into ownership, turbary rights etc.);
- Stakeholder consultation and community engagement (meeting with stakeholders to outline restoration plans and consider any concerns raised by the local community);
- Compensation/land acquisition (compensation or acquisition of lands required to implement the required restoration measures on private lands);
- Appropriate Assessment Screening;
- Compilation of tender/construction documents including preparation of health and safety file;
- Surveying and setting out of the Works;
- Implementation of restoration measures (including construction supervision and contract administration);
- Post-Works inspections and preparation of as-built survey information;
- Update of restoration plan to outline Works completed and remaining Works required in future including updating of all Works within a GIS-based data viewer.

# 5.2 Progress to date

Progress to date has been focused largely on preparatory actions ahead of the implementation of measures, with no physical restoration Works completed to date at Ballynamona Bog.

## 5.2.1 Hydrological characterisation

#### Status – Complete

Detailed hydrological characterisation of Ballynamona Bog has been completed. This comprised detailed surveys of the high bog and cutover to collect data to enable the restoration plan to be refined, as well as identifying opportunities for enhanced restoration measures comprising bunding on the high bog. A hydrological monitoring network was established in 2020, comprising piezometer nests at thirteen locations across the cutover. These are monitored at frequent intervals to assess the hydrological impact of restoration measures and this information is used as a feedback mechanism in reviewing the restoration plan.



Figure 4.1 Location of hydrological monitoring network at Ballynamona Bog

# **5.2.2** Review of proposed restoration measures in line with best practice at time of implementation

#### Status – Complete

Following detailed hydrological characterisation of Ballynamona Bog in 2021, a comprehensive review of proposed restoration measures was completed which identified the potential to implement enhanced measures including cell bunding across cutover areas. Details of proposed restoration measures at Ballynamona are illustrated in Map 2.

# 5.3 Detailed ecological surveys

#### Status – Complete

The most recent ecotope survey of Ballynamona Bog was completed in 2000 (Dewin & MacGowan

2000). A review of this survey data by NPWS estimates at the area of ARB at the time of the survey was 12.0 ha. However, it can be assumed (based on the known trend at other sites) that a proportion of ARB is likely to have been lost from the site (NPWS 2016).

In addition to the high bog survey, a cutover habitat survey was carried out in 2021 in accordance with Irish Wildlife Manual No. 128 'The Habitats of Cutover Raised Bog' (Smith & Crowley, 2020). This survey involved detailed mapping of the various vegetation communities occurring on the cutover bog and also classified these in terms of sensitivity to damage from restoration activities. Most areas were found to be of negligible or lower sensitivity, however, there were several pockets of medium and high sensitivity vegetation. This mapping together with mapping of the high bog ensures the restoration plan takes into account the existing sensitive habitats present on site to minimize potential impacts and also establishes a baseline status that can be used to monitor the results of measures.

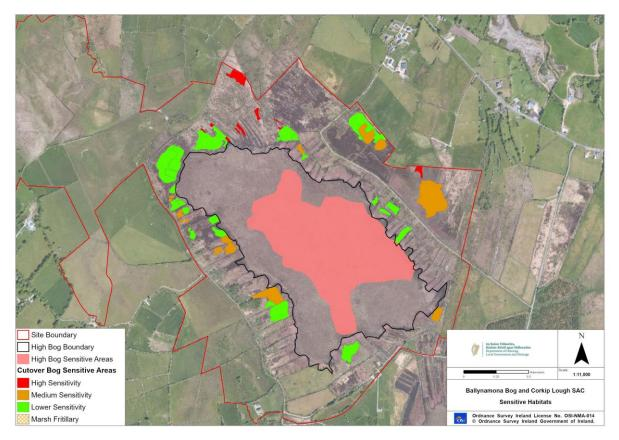


Figure 4.2 Sensitive habitats mapped at Ballynamona Bog SAC

# 5.3.1 Landownership Investigations

#### Status – Complete

Comprehensive landownership investigations have been completed at Ballynamona Bog. These have identified that there is a mixture of public and private ownership. In addition, there are some areas where private individuals hold turbary rights. These investigations have identified individuals to be consulted at the nest stage in the restoration plan implementation process.

## 5.3.2 Stakeholder consultation and community engagement

#### Status – Ongoing (partially complete)

Comprehensive stakeholder consultation and community engagement has been carried out at Ballynamona Bog. This has included meeting with several private individuals owning the freehold or

having a turbary right at the bog.

#### 5.3.3 Compensation/land acquisition

#### Status – Ongoing (partially complete)

Compensation has been offered to all landowners and turbary right holders within the bog. Some landowners have now accepted compensation, with a small number of individuals that have outstanding concerns to be resolved. These discussions are ongoing and it is anticipated that these issues will be resolved.

#### 5.3.4 Appropriate Assessment Screening

#### Status – Complete

An Appropriate Assessment Screening report has been prepared to consider the potential for significant effects on any European Sites from the implementation of the restoration plan at Ballynamona Bog. As the bog has been selected as a Special Area of Conservation for the presence of raised bog habitats, the proposal to allow restoration measures to take place in Ballynamona Bog SAC **is directly connected with and necessary to the management of this site as a European site**. The proposed restoration measures are essential to support the reestablishment of appropriate hydrological conditions within the SAC to enable nature conservation targets for Active Raised Bog (ARB) at this SAC to be met.

However, following a precautionary approach and to inform a risk assessment, screening for Appropriate Assessment was undertaken to assess, in view of best scientific knowledge and in view of the conservation objectives of those European sites considered, whether or not the project, individually or in combination with other plans or projects, is likely to have a significant effect on any European site.

The findings of this screening exercise determined that the proposed restoration measures:

- Will not give rise to potential likely significant effects on the Qualifying Interests/Special Conservation Interests of any other European site within the project's zone of influence, in view of best scientific knowledge and in view of the conservation objectives of those sites; and
- Will not give rise to potential in-combination or cumulative effects with the other plans or projects considered.

#### 5.3.5 Compilation of tender/construction documents and Health & Safety file

#### Status – Commenced

A work package comprising details of restoration measures that could be implemented (where landowner permissions were in place) is currently being compiled together with detailed specifications for the proposed measures (including the high bog contour bund). In addition, a health and safety file is also being compiled to ensure the Works could be carried out in accordance with the Safety, Health and Welfare at Work (Construction) Regulations. Generally, this work involves the following activities:

- Identify hazards arising from the design of the various schemes.
- Eliminate these hazards, or where not practicable to do so, reduce the risk of these hazards.

#### 5.3.6 Surveying setting/out of the Works

#### Status – Not started

The surveying and staking out of drains and dams can be difficult due to the nature of the bog environment. Vegetation and soft ground conditions can make identification of features and surveying of same difficult and potentially dangerous. The setting out of the Works is generally done using bamboo stakes to mark the locations of the restoration measures that are to be constructed such as the dams or bunds. Setting out Works has not yet commenced at Ballynamona Bog as this depends on the final work package compiled which is currently in progress. This activity provides an additional opportunity to review the restoration measures in detail on the ground and where necessary minor modifications can be made (e.g., adjusting the placement of particular dams due to dense vegetation coverage or alignment of bunds due to ground conditions). This ensure that the risk of damage to the raised bog is minimized as inadequate planning can increase the risk of machines entering unsuitable areas.



Figure 4.3 Example of setting out dams on an area of high bog

#### 5.3.7 Implementation of restoration measures

#### Status – Not started

None of the restoration Works at Ballynamona Bog have been completed. The plans also include 589 dams to be installed and 10km of contour bunding to be constructed.

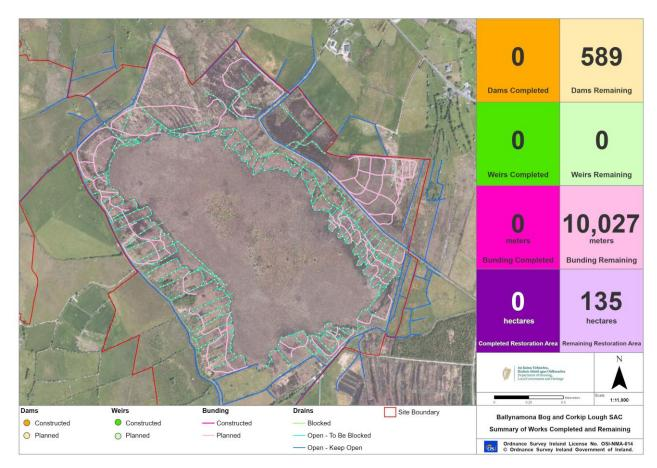


Figure 4.4 Summary of Works completed to date and Works remaining

## 5.3.8 Post-Works inspections and preparation of as built survey information.

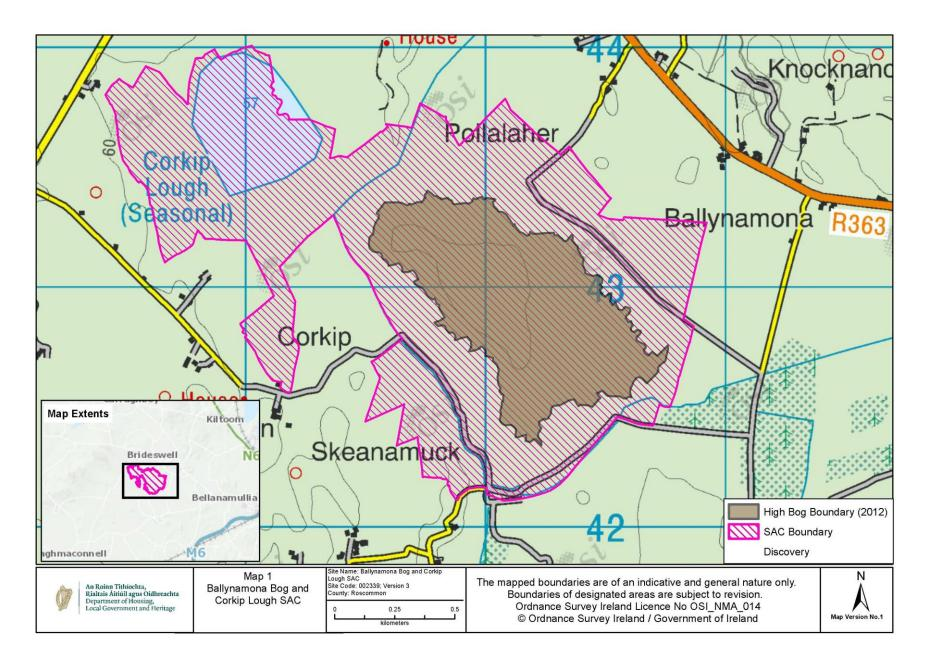
#### Status – Not started

No post work inspections have been carried out as restoration measures have not commenced on this site. These inspections will include detailed aerial surveys of the bog to collect high-resolution ortho-imagery and oblique images to ensure a detailed as-built drawing can be prepared.

# 5.3.9 Update of restoration plan to outline Works completed and remaining Works required in future.

#### Status – Ongoing

The restoration plan has been updated to include for the construction of enhanced measures such as cell bunding. It is proposed that 589 dams to be installed and 10km of cell bunding to be created across the bog. It is anticipated that these Works will commence in 2023 when consent from landowners is received. As this restoration plan is a live document, it is anticipated that restoration measures will be reviewed on an ongoing basis as experience and best-practice evolves nationally and internationally.



Map 1 - Ballynamona Bog and Corkip Lough SAC Boundary



Map 2 - Ballynamona Bog and Corkip Lough SAC Proposed Restoration

## 6 References

Fernandez, F., Connolly K., Crowley W., Denyer J., Duff K. & Smith G. (2014) Raised bog monitoring and assessment survey 2013. Irish Wildlife Manuals, No. 81. National Parks and Wildlife Service, Department of Arts, Heritage and Gaeltacht, Dublin, Ireland.

Fossitt, J. (2000) A Guide to Habitats in Ireland. The Heritage Council, Ireland.

Kelly, L. & Schouten, M.G.C. (2002) Vegetation. In: Schouten, M.G.C. (ed.), Conservation and restoration of raised bogs: geological, hydrological and ecological Studies. Dúchas – The Heritage Service of the Department of the Environment and Local Government, Ireland; Staatsbosbeheer, the Netherlands; Geological Survey of Ireland, Dublin. pp. 110-169.

Mackin, F., Barr, A., Rath, P., Eakin, M., Ryan, J., Jeffrey, R. & Fernandez Valverde, F. (2017a) Best practice in raised bog restoration in Ireland. *Irish Wildlife Manuals, No. 99*. National Parks and Wildlife Service, Department of Culture, Heritage and the Gaeltacht, Ireland.

Mackin, F, Flynn, R, Barr, A & Fernandez-Valverde, F. (2017b) Use of geographical information system-based hydrological modelling for development of a raised bog conservation and restoration programme. *Ecological Engineering*, 106(Part A); pp. 242-252.

NPWS (2016a) Conservation objectives: Ballynamona Bog and Corkip Lough SAC (site code 002339). Version 1. National Parks and Wildlife Service, Ireland.

NPWS (2016b) Ballynamona Bog and Corkip Lough SAC (site code 002339) Conservation objectives supporting document - raised bog habitats. National Parks and Wildlife Service, Ireland.

(http://www.npws.ie/sites/default/files/publications/pdf/Knockacoller%20Bog%20SAC%20(002333) %20Conservation%20objectives%20supporting%20document%20-%20Raised%20Bog%20habitats%20[Version%201].pdf)

Regan, S., Swenson, M., O'Connor, M. & Gill, L. (2020). Ecohydrology, Greenhouse Gas Dynamics and Restoration Guidelines for Degraded Raised Bogs. A report prepared for the Environmental Protectional Agency, Ireland.

Smith, G.F. & Crowley, W. (2020) The habitats of cutover raised bog. Irish Wildlife Manuals, No. 128. National Parks and Wildlife Service, Department of Housing, Local Government and Heritage, Ireland.

# 7 Glossary & Acronyms

ACTIVE RAISED BOG (ARB)	Areas of uncut raised bog where the conditions are right for peat to continue to form, and where species of plants and animals typical to intact bogs can
	thrive. ARB is listed as a priority habitat in Annex I of the Habitats Directive.
ANNEX I	Annex I of the EU Habitats Directive lists natural habitats types of Community interest whose conservation requires the designation of SACs.
ANNEX II	Annex II of the EU Habitats Directive lists animal and plant species of Community interest whose conservation requires the designation of SACs.
BIODIVERSITY	A general term used to describe all aspects of biological diversity including the number of species present in a given environment, the genetic diversity present within a species and the number of different ecosystems present within a given environment.
BOG WOODLAND	Woodland formed on a wet peaty substrate, with permanently high groundwater level. The water is poor in nutrients (ombrotrophic) and the ground surface has high cover of bog moss species, with active peat accumulation taking place. Bog Woodland is listed as a priority habitat in Annex I of the Habitats Directive. It differs from dry woodland on bog where peat accumulation is not taking place.
BUNDING	An impervious embankment of material (peat or other) that provides a barrier to retain water behind it.
CARBON SEQUESTRATION	The capture and long-term storage of atmospheric carbon dioxide, including that accumulated by a bog or fen.
CATCHMENT	An area of land contributing water that drains to a defined point. The term river catchment refers to the area of land that drains into a particular river system and is synonymous with the term drainage basin or watershed.
CUTOVER	Areas of bog that have been previously cut (by hand or by mechanical means), although not down to the underlying inorganic substrate. Cutover areas normally consist of a mosaic of cut areas, face banks, pools, drainage ditches, uncut areas of peat, scrub, grassland etc.
DEGRADED RAISED BOG (DRB)	The area of high, uncut bog which has been damaged by human activities but which could be restored to active raised bog again through restoration measures within a period of 30 years. It is listed in Annex I of the Habitats Directive.
ECOLOGY	The study of the interactions between organisms, and their physical, chemical and biological environment.
ECOSYSTEM SERVICES	Humankind benefits from a multitude of resources and processes that are supplied by ecosystems. Collectively, these benefits are known as ecosystem services and include products like clean drinking water and processes such as the decomposition of wastes.
EROSION	The processes whereby the materials of the earth's crust are dissolved, or worn away and simultaneously moved from one place to another by natural processes which include weathering, solution, corrosion and transportation.

EVAPOTRANSPORATION Water loss to the atmosphere from soil and other surfaces (evaporation) vegetation (transpiration).						
FACEBANK	Areas at the edge of the high bog where peat cutting has taken place. This is an ecotope that is highly degraded and absent of typical <i>Sphagnum</i> species.					
FAUNA	Animal life.					
FAVOURABLE CONSERVATION CONDITION	This is the condition of a habitat or species considered to be favourable at site level. Favourable conservation condition is defined by site-specific conservation objectives (SSCOs). The maintenance of habitats and species within sites at favourable condition will contribute to the maintenance of favourable conservation status of those habitats and species at a national level.					
FAVOURABLE CONSERVATION STATUS	According to the Habitats Directive the conservation status of a natural habitat will be taken as "favourable" when: its natural range and areas it covers within that range are stable or increasing, and the specific structure and functions which are necessary for its long term maintenance exist and are likely to continue to exist for the foreseeable future, and the conservation status of its typical species is favourable.					
FLORA	Plant life.					
FLOW ATTENUATION	Slowing flow of water out of an area. This is a common method for reducing risk of flood in urban areas whereby diversion channels store water in attenuation ponds. Intact peatlands typically offer natural flow attenuation through slowing flow as a result of higher storage capacity and increased hydraulic roughness, while degraded peatlands are much less effective at attenuating flow as the peat is dried out encouraging overland flow.					
HABITAT	Refers to the environment defined by specific abiotic and biotic factors, in which a species lives at any stage of its biological cycle. In general terms it is a species' home.					
HABITATS DIRECTIVE	Council Directive 92/43/EEC of 21 May 1992 on the conservation of natural habitats and of wild fauna and flora.					
HEAD	Hydrological term which is a measure of the height to which water can raise itself above an arbitrary given level or datum.					
HIGH BOG	The area of bog which has not previously been cut.					
HYDROLOGICAL PROCESSES	The movement of water through a catchment area including freshwater and seawater inputs, water level changes and drainage mechanisms which are all influenced by the underlying geology.					
LAGG	A term used to describe the natural habitat that occurs in the transitional zone between the bog and the mineral soil around a raised bog. Few intact lagg					

zones remain around raised bogs in Ireland as they are typically the first location to be damaged by drainage.

- LIDAR A remote sensing technology that measures vertical surface elevation by illuminating a target with a laser and analysing the reflected light usually obtained using a low-flying aeroplane. This provides detailed information on the surface elevations across an area.
- LIFE An EU financial instrument supporting environmental and nature conservation projects throughout the EU.
- MARGINAL DRAIN Drains on the margins of a raised bog typically on cutover for the purpose of draining spread-grounds to facilitate turf-cutting.
- MICROTOPOGRAPHY Variations in elevation at a relatively small scale. Generally the higher points are no more than a metre higher than the low points, and only a couple of metres across. On a high bog this consists of hummocks, hollows, pools, flats and lawns.
- MINEROTROPHIC Refers to soils and vegetation whose water supply comes mainly from streams or springs. This water has flowed over or through rocks or other minerals, often acquiring dissolved chemicals which raise the nutrient levels and reduce the acidity.

NATURAL HERITAGE

- AREA (NHA) These are conservation areas designated for protection under The Wildlife (Amendment) Act 2000. NHAs are considered important for the habitats present or which holds species of plants and animals whose habitat needs protection.
- NPWS National Parks and Wildlife Service.
- OMBROTROPHIC Refers to a type of peatland that receives all of its water and nutrient from precipitation falling directly on its surface.
- PIEZOMETER A piezometer is a device used to measure head. In the case of groundwater a piezometer will provide head at a given point.
- HABITAT These are habitats where peat is actively forming. It includes typical ombrotrophic raised bog vegetation as well as lagg or fen vegetation that indicate that peat is actively forming.
- PRIORITY HABITAT A subset of the habitats listed in Annex I of the EU Habitats Directive. These consist of habitats which are in danger of disappearance and whose natural range mainly falls within the territory of the European Union. These habitats are of the highest conservation status and require measures to ensure that their favourable conservation status is maintained.
- RAISED BOG Rain-fed peatland ecosystems that develop primarily in areas with topographic depressions, where drainage may be impeded by a high groundwater table, or by low permeability of the underlying substrata such as clay. Peat accumulation, over time, elevates the ground surface above surrounding areas to form a raised dome.
- RESTORATION ZONE A specified area within a site where restoration measures have been proposed. Restoration zones have been defined for each raised bog SAC based on factors including hydrological conditions, existing and expected habitats following restoration. This allows restoration measures for each raised bog SAC to be split into manageable units.

SITE-SPECIFIC

CONSERVATION OBJECTIVE	A site-specific conservation objective aims to define the favourable conservation condition of a habitat or species at site level. The maintenance of habitats and species within sites at favourable condition will contribute to the maintenance of favourable conservation status of those habitats and species at a national level.
SPECIAL AREA OF CONSERVATION	Area designated for the conservation of habitats and/or species under the Habitats Directive.
SPREAD-GROUNDS	Area where turf is spread after cutting to dry out, typically drained cutover bog or agricultural areas adjacent to the high bog.
STATUTORY NATURE RESERVE	A Statutory Nature Reserve is an area of nature conservation interest that has been designated by Ministerial Order under the Wildlife Act, 1976.
SUBSIDENCE	Term referring to the sinking of land resulting from natural activity or human activity. Within peat subsidence occurs due to loss of water for example as a result of drainage.
TILL	Geological term referring to unsorted material deposited by glacial ice and showing no stratification. It is often referred to as boulder clay.
TOPOGRAPHY	The arrangement of the physical features of an area.